RELOCATION GUIDE

Welcome to Charleston | SC | USA








TABLE OF CONTENTS

- Welcome to Charleston | SC | USA
- Charleston Regional Map
- Communities:
 - Berkeley County Charleston County Dorchester County
- Education K-12:
 - Berkeley County District Charleston County District Dorchester County District 2 Dorchester County District 4
- Private Schools
- Higher Education and Lifelong Learning
- Working in Charleston
- Health and Wellness
- Getting Around
- Recreation and Sports
- Arts and Culture
- Quick Reference: (Links)

The Pineapple: Charleston's Welcome Symbol of Hospitality

As you explore the region and particularly historic Charleston, you may notice pineapples featured in architecture, décor and gift items. This

community has always been a seaport and in Colonial times, sea captains returning from trading voyages began spearing a pineapple at their home's entrance. This signified the successful completion of a venture and said, "My door is open to visitors!" The pineapple is just a token of this feeling as we welcome you home. Visit <u>Charleston Magazine</u> for more.

To return to the Table of Contents, click the pineapple footer at the bottom of each page

Copyright © 2016 Charleston Regional Development Alliance

Unless otherwise stated, the material published within this document including text, logos and images is copyright of Charleston Regional Development Alliance (CRDA.) No part may be reproduced, in whole or in part, without the specific written permission of the CRDA.

WELCOME









Welcome to Charleston | South Carolina | USA

Like waves on our beautiful beaches, the accolades keep rolling in:

- "World's Best City," *Travel* + *Leisure* readers
- "Greatest Places to Live," Outside Magazine
- Top U.S. culinary destination, Bon Appetit
- A "Best Place for Jobs," Forbes
- A "Best city for Tech," *DataFox*
- "Millennial talent magnet," USA Today ullet

This relocation guide offers a deeper glimpse of what makes our community special and provides helpful resources for making this three-county region your new home. This metro region is a thriving, dynamic, historically rich, culturally vibrant place to visit, live, eat, work, play, raise a family and retire. We invite you to get to know us and stay awhile.



Welcome to the Charleston Region




In the United States, a metro area is a geographical region with a relatively high population density at its core and close economic ties throughout. The Charleston metro region is comprised of Berkeley, Charleston and Dorchester counties and 27 municipalities.

You can choose from beach living, golf communities, historic urban areas, suburban neighborhoods, equestrian rural areas, farms and more. The individual character of various residential communities in Berkeley, Charleston and Dorchester counties are highlighted on the following pages.

Median home prices listed are for single family detached homes. Source: Charleston Trident Association of Realtors, 2016.



Welcome to the Charleston Region



DANIEL ISLAND

2015 Population (for zip code 29492): 11,501

Median home price: \$595,000

Municipal Government: City of Charleston

Service District: S.C. Electric & Gas Co. Charleston Water System

Schools: Berkeley County School District

More Info: Berkeley County Government

Situated on 4,000 acres surrounded by the Wando and Cooper Rivers, this master-planned community (annexed by the City of Charleston but located within Berkeley County) is easily accessed by Interstate-526. The island's nine different neighborhoods are anchored by a central commercial district with groceries, banks, restaurants and shops, as well as headquarters of two major IT companies: Benefitfocus and Blackbaud.

Housing options range from luxury executive waterfront or golf course homes, to single family homes, apartments and condos, all in close proximity to bicycle and running paths, parks and waterways. A haven for those who love active lifestyles and sports, Daniel Island boasts swimming pools, two golf courses, a professional soccer arena and a world-class tennis facility that hosts the annual professional WTA Volvo Car Open, as well as outdoor concerts, festivals and events.





GOOSE CREEK

2015 Population: 40,633

Median Home Price: \$133,600

Municipal Government: City of Goose Creek

Service District: S.C. Electric & Gas Co. Berkeley Electric Cooperative Goose Creek Water Service Berkeley County Water and Sanitation

Schools: Berkeley County School District

More Info: Berkeley County Government

One of the region's fastest growing municipalities, suburban Goose Creek was heralded as a "best place to raise kids" by *Bloomberg Businessweek* two years in a row (2011-2012) and most recently as one of the most affordable places in the state. As the most densely populated city in Berkeley County and home to the

Naval Weapons Station, Goose Creek is family and neighborhood-oriented.

Popular developments include: Crowfield Plantation with Crowfield Golf Club and Cane Bay Plantation, which also features a Del Webb neighborhood attractive to active empty-nesters and retirees. Some of the region's largest new developments, including Carnes Crossroads, Wildcat and Cane Bay Plantation, are underway in Goose Creek/Moncks Corner area, and a full-service Roper St. Francis Hospital is under construction nearby.





MONCKS CORNER

2015 Population: 9,873

Median Home Price: \$183,350

Municipal Government: Town of Moncks Corner

Service District: <u>Berkeley County Water</u> <u>and Sanitation</u> <u>Berkeley Electric Cooperative</u> <u>Santee Cooper</u>

Schools: Berkeley County School District

More Info: Berkeley County Government

Amidst towering cypress groves that shade former rice plantations, Moncks Corner is a rural gem in the northern corner of Berkeley County. Historically a significant trade and transportation hub with its train depot and canal system, and now home to two Google data centers, Moncks Corner remains

central to the vital flow of information that keeps our world humming.

Though mostly a quiet, rural community, new neighborhoods and developments are expanding the residential options. Popular neighborhoods include Moss Grove Plantation, Cypress Grove, Oak Hill Plantation, and Stoney Creek. Along with numerous opportunities for hunting, boating and fishing, the Trappist monastery, Mepkin Abbey, offers beautiful gardens for exploration, and Cypress Gardens offers an intimate glimpse of a unique habitat featured in the movie, "The Notebook."



ST. STEPHEN

2015 Population: 1,814

Median Home Price: \$95,100

Municipal Government: Berkeley County

Service District: <u>Berkeley County Water</u> <u>and Sanitation</u> <u>Berkeley Electric Cooperative</u> <u>Santee Cooper</u>

Schools: Berkeley County School District

More Info: Berkeley County Government



On the east side of Lake Moultrie and at the northern edge of the pristine and peaceful Francis Marion National Forest, St. Stephen offers beautiful rural living and affordable prices for those who seek a quieter, smaller community that is still in easy proximity to the region's urban core.

Recreational access to fishing, boating and water sports on Lake Moultrie as well as to hiking, exploring, hunting and bird-watching in the adjacent Francis Marion National Forest make St. Stephen attractive to outdoor enthusiasts.



SUMMERVILLE

2015 Population: 48,848

Median Home Price: \$205,990

Municipal Government: Town of Summerville

Service District: S.C. Electric & Gas Co. Commissioners of Public Works

Schools: Berkeley County School District

More Info: Berkeley County Government



The Town of Summerville is mainly located in Dorchester County, but some parts including the master-planned community Nexton, fall in Berkeley County. Nexton, South Carolina's first gigabit community, is designed for those seeking live/work/play convenience, with Class-A office space, restaurants, hotels, an elementary school and neighborhoods designed for multi-generational living at multiple price points and a network of nature and bike trails, parks, and open space. For more information on Summerville, click here.



Charleston County



AWENDAW/ MCCLELLANVILLE (rural Charleston County East)

2015 Population *(combined)*: 1,901

Median Home Price: \$277,400

Municipal Government: Town of Awendaw Town of McClellanville

Service District: <u>Berkeley Electric Cooperative</u> <u>S.C. Electric & Gas Co.</u> <u>Awendaw Water Department</u> McClellanville: No public water

Schools: Charleston County School District

More Info: Charleston County Government

North of Mount Pleasant on Highway 17, the fishing and shrimping villages of Awendaw and McClellanville are quaint, quiet, close-knit communities that are bordered by the Intracoastal Waterway to the east and the Francis Marion

National Forest to the west.

McClellanville's picturesque waterfront, old churches and shrimping docks are testimony to a salty livelihood that has supported generations of Lowcountry families. A 20-30-minute drive south to Mount Pleasant and I-526 or north to Georgetown make living in these charming small towns feasible for those who work elsewhere.



CHARLESTON PENINSULA

2015 Population: 35,209

Median Home Price:

Upper Peninsula "Above Crosstown"
\$362,000 *Lower Peninsula* "Historic District"
\$800,000

Municipal Government: City of Charleston

Service District: S.C. Electric & Gas Co. Charleston Water System

Schools: Charleston County School District

More Info: Charleston County Government



The historic peninsula framed by the Wando, Cooper, and Ashley Rivers is the region's urban hub and harbor, which includes the deepwater Port of Charleston. Home to historic churches and synagogues, museums, galleries and award-winning restaurants, the peninsula is also one of the Southeast's best shopping districts noted for local boutiques, fine art and antiques. Campuses of the College of Charleston, The Citadel and the Medical University of South Carolina are interwoven among walkable, bikable neighborhoods, parks and "boroughs."

Housing options range from multi-million dollar historic mansions and luxury condominiums South of Broad Street, to apartments and smaller old homes loaded with character in Radcliffeborough, to a mix of 19th century Charleston single homes and contemporary townhomes in the Cannonborough/Elliottborough neighborhoods, to quaint bungalows and fixer-uppers in Wagener Terrace and the upper peninsula area.





FOLLY BEACH

2015 Population: 2,614

Median home Price: \$490,300 **Municipal government**: City of Folly Beach

Service District: S.C. Electric & Gas Co. Charleston Water System Folly Beach Public Works

Schools: Charleston County School District

More Info: Charleston County Government

Where James Island ends as Folly Road crosses Folly River, the "Edge of America" begins. Folly Beach is home to families, artists, surfers, beach bums, and vacation-goers alike.

Landmarks such as the painted "Folly Boat" abandoned on the causeway after Hurricane Hugo and Bowen's Island Restaurant, famed for fresh you-shuck oysters, and the Morris Island Lighthouse, add to the island's colorful character. In the summer, the Tides hotel offers free movies on the beach. Folly retains much of its weathered old island charm. Dogs are allowed on the beach at certain times.





ISLE OF PALMS

2015 Population: 4,371

Median Home Price: \$675,000

Municipal Government: City of Isle of Palms

Service District: S.C. Electric & Gas Co. Isle of Palms Water and Sewer

Schools: Charleston County School District

More Info: Charleston County Government

Just across Breach Inlet from Sullivan's, the Isle of Palms offers a similarly relaxed and welcoming beach vibe. While the Isle of Palms is predominantly residential, it

does feature a number of restaurants, bars, stores and businesses in its larger commercial district, as well as a few hotels, a marina and many vacation rental properties.

At the northern tip of the island, Wild Dunes Resort is an exclusive private community with two golf courses, a tennis facility and a convention pavilion. The Isle of Palms Connector crosses a breathtaking expanse of the Intracoastal Waterway to join the island with the northern part of Mount Pleasant and convenient access to Highway 17 and Interstate-526.



Hollywood/Ravenel

(rural Charleston County West)

2015 Population: Town of Hollywood: 4,962 Town of Ravenel: 2,600


Median Home Price: Town of Hollywood: \$182,100 Town of Ravenel: \$150,800

Municipal Government: Town of Hollywood Town of Ravenel

Service Districts: S.C. Electric & Gas Co. Charleston Water System

Schools: Charleston County School District

More Info: Charleston County Government



Hollywood and Ravenel are small rural towns between the Edisto and Stono rivers, where country homes amid farmland and hunting preserves attract those seeking privacy and natural beauty.

The Plantation at Stono Ferry features a private equestrian facility for riding & boarding horses, a championship par-72 golf course, and a number of home sites with Intracoastal and marsh views. It hosts the Charleston Cup steeplechase race annually in the fall. The nearby Hyde Park Farm & Polo Club in Ravenel sports a US Polo Association regulation field which is open for play, practice, and for the annual Spring and Fall polo matches.





JAMES ISLAND

2015 Population: 11,789 **Median Home Price**: \$280,000

Municipal Government: Town of James Island

Service District: S.C. Electric & Gas Co. Charleston Water System

Schools: Charleston County School District

More Info: Charleston County Government

A popular bedroom community with quick access to downtown Charleston, James Island has a distinct character: down-to-earth, independent, and family-friendly. Carved by tidal creeks and marshes, James Island offers residents expansive waterway vistas. Many neighborhoods here were developed in the 1980-90s, so established homes tend to be slightly older and shaded by established tree canopies.

However, a lot of homes, apartments, and condos are newly built and/or under construction. James Island County Park with its water parks and annual Festival of Lights, and the Terrace Theater, which features independent films, are favorite community perks.





JOHNS ISLAND/ KIAWAH/SEABROOK

2015 Population: Johns Island: 21,421 Kiawah: 1,749 Seabrook: 1,844

Median home price: John's Island: \$285,700 Kiawah: \$766,200 Seabrook: \$443,800

Municipal government: Johns Island: <u>City of Charleston</u> <u>Town of Kiawah Island</u> <u>Town of Seabrook Island</u>

Service District: <u>S.C. Electric & Gas Co.</u> <u>Charleston Water</u> System (Johns Island) <u>Berkeley Electric Cooperative (Johns Island)</u> <u>Kiawah Island Utilities</u> <u>Seabrook Island Utility Commission</u>

Schools: Charleston County School District

More Info: Charleston County Government

For generations, families have plowed the earth here, fished the waterways and abided by the slow rhythms of a sea island, and today this rural lifestyle continues, albeit with more residents and new neighborhoods. Johns Island is home to the Charleston Executive Airport and the ancient Angel Oak. Neighborhoods like The Preserve at Fenwick Hall, Grimball Gates and Headquarters Island, as well as freestanding farm or equestrian homes, attract those who savor a quiet, peaceful pace. Adjacent Wadmalaw Island and Rockville are equally lovely and more remote.

At the end of Johns Island are Kiawah and Seabrook Islands, renowned for worldclass golf courses, luxury homes, beautiful stretches of uncrowded beach and fine dining and boutiques. Both islands have year-round and seasonal residents and a range of homes, townhomes and condominiums.





Mount Pleasant

2015 Population: 78,988

Median Home Price: \$386,500

Municipal Government: Town of Mount Pleasant

Service District: S.C. Electric & Gas Co. Mt. Pleasant Water Works

Schools: Charleston County School District

More Info: Charleston County Government

Mount Pleasant, once a quiet fishing and shrimping village, has matured into the state's fifth largest municipality. Excellent public schools and a mix of old established neighborhoods and new suburban developments, make Mount Pleasant attractive to both families and young professionals.

Patriots Point, the picturesque shrimping lane-turned-dining destination of Shem Creek, and the legendary oak alleé of Boone Hall Plantation all draw tourists. The town boasts an excellent recreation department, and an array of stores and restaurants.

Neighborhoods range from the quaint Old Village with its classic soda-fountain pharmacy and the Pitt Street Bridge fishing/walking pier, to the award-winning new urbanism neighborhood of I'On and the adjacent oak-draped streets of Hobcaw, to large planned developments like Park West, Dunes West and Carolina Park further north on Highway 17.





NORTH CHARLESTON

2015 Population: 108,304

Median Home Price: \$142,000

Municipal Government: City of North Charleston

Service District: S.C. Electric & Gas Co. Charleston Water System

Schools: Charleston County School District

More Info: Charleston County Government



North Charleston is an energized city offering affordable real estate and diverse neighborhoods in proximity to job centers and Charleston International Airport (CHS). Park Circle neighborhood, designed in the early 20th century by Frederick Law Olmsted's firm, has become one of the region's trendiest neighborhoods,

where artists, entrepreneurs and young families are breathing new life into classic bungalows.

Nearby, new construction at Mixson and the sustainably-minded Oak Terrace Preserve are close to the restaurants and shops on North Charleston's old main street, Montague Avenue, and to the city's lovely Riverfront Park. This centrally located city covers all three counties and is a fast-growing hub for business. It's home to Boeing South Carolina as well as the Charleston Area Convention Center and Performing Arts Center, and Trident Technical College. For more information on North Charleston, click here.



SULLIVAN'S ISLAND

2015 Population: 1,915

Median Home Price: \$1,389,700

Municipal Government: Town of Sullivan's Island

Service District: S.C. Electric & Gas Co. Sullivan's Island Water System

Schools: Charleston County School District

More Info: Charleston County Government



Sullivan's Island is mostly a residential island with a tight-knit community of nearly 2000 people. On weekends and holidays an influx of beach-goers come to enjoy Sullivan's and Isle of Palms' wide beaches and gentle waves, but the year-round

lifestyle on both islands is relaxed and friendly.

Sullivan's offers a mix of cozy old cottages and newer larger homes, with plenty of wide porches with pelicans soaring overhead. With no hotels and limited rental properties, Sullivan's offers a small town beach feel with easy proximity to the region's urban cores.



WEST ASHLEY

2015 Population: 70,044

Median Home Price: \$200,000

Municipal Government: City of Charleston

Service District: S.C. Electric & Gas Co. Charleston Water System

Schools: Charleston County School District

More Info: Charleston County Government



The City of Charleston's original "suburb," West Ashley, located west of the Ashley River, offers a mix of mid-century subdivisions graced with the character and solid construction of days gone-by, as well as newer developments further south down Highway 17 in the Bee's Ferry and Shadowmoss areas.

The Crescent has stately brick homes with spacious moss-draped yards, some fronting the Intracoastal Waterway. Nearby are the classic ranch-style homes of Old Windemere, and Northbridge. Byrnes Downs' timeless bungalows are ideal for starter homes or fans of the small house trend. The West Ashley Greenway, a 10-mile protected bicycle and pedestrian spine, connects neighborhoods to the restaurants, coffee shops and bars in the hip Avondale district. There's also plenty of walking and exploring to do at Charles Towne Landing, a lovely waterfront state park commemorating South Carolina's first English settlement.



Dorchester County



NORTH CHARLESTON

2015 Population: 108,304

Median Home Price: \$142,000

Municipal Government: City of North Charleston

Service District: S.C. Electric & Gas Co. Charleston Water System

Schools: Charleston County School District

More Info: Dorchester County Government

This centrally located city covers all three counties and is a fast-growing hub for business. Within close proximity to Dorchester County's largest employer, Robert Bosch, North Charleston is home to a mix of several large newer and classic style neighborhoods. One of the Lowcountry's premier baseball and softball facilities, Wescott Park offers a prime sports and recreation complex for the community

including a new premiere aquatics center set to begin construction soon. Other neighborhoods offer top of the line amenities within close range of various retail centers in the area.

With new high end residential developments like Coosaw Creek and Wescott Plantation, North Charleston has seen rapid growth in the Dorchester County portion of the City between the Ashley River and I-26 and provides great access to many of the important quality of life features our residents value. For more information on North Charleston, click here.



SUMMERVILLE

2015 Population: 48,848

Median Home Price: \$205,990

Municipal Government: Town of Summerville

Service District: S.C. Electric & Gas Co. Commissioners of Public Works

Schools: Dorchester District 2

More Info: Dorchester County Government



With stately Victorian homes, azalea-flanked cottages and a quaint Main Street, residents appreciate Summerville's small town, family-oriented ambiance along with all the amenities (a YMCA, excellent recreation programs, good schools) of

a larger city. Located right off I-26, Summerville is Dorchester County's largest city and an easy commute to major employers such as Volvo, Robert Bosch, Boeing, and to downtown Charleston.

New master-planned communities such as Summers Corner, feature traditional style homes and a "community in the garden" feel, with bountiful green space, award-winning District 2 schools, and Clemson University Master Gardeners. For more information on Summerville, click here.





RIDGEVILLE (rural Dorchester County)

2015 Population: 1,836

Median Home Price: Rural Dorchester County: \$111,000 Greater Summerville: \$194,900

Municipal Government: Town of Ridgeville (843) 871-7960

Service District: Ridgeville Water Department (843) 873-3286 SC Electric & Gas Co.

Schools: Dorchester District 4

More Info: Dorchester County Government

Just a few miles north of Summerville's burgeoning growth line, Ridgeville offers a peaceful rural lifestyle while still in convenient range of urban centers. Mature stands of cypress grace the nearby Francis Beidler Forest, an Audubon Sanctuary and home of Four Holes Swamp where the largest

remaining stand of virgin Bald Cypress/Tupelo Gum forest in the world still thrive. Also nearby, Givhans Ferry State Park on the Edisto River is popular with fishermen, paddlers, and picnickers.

A small community rich in natural resources and easy living, Ridgeville residents welcome new neighborhoods and growth but still consider Vaughn's General Store (circa 1933) their mainstay and embrace their community's friendly, down-to-earth ambiance.





ST GEORGE

(rural Dorchester County communities)

2015 Population: 2,176

Median Home Price: \$139,800

Municipal Government: Town of St. George: 843-563-3032 Dorchester County

Service District: Edisto Electric Cooperative Dorchester County Water and Sewer Department

Schools: Dorchester School District 4

More Info: Dorchester County Government

Near the intersection of two major interstates, I-26 and I-95, St. George is nestled away at the western end of Dorchester County. Serving as the county seat, it offers a quaint downtown characterizing the history and heritage of the small community. Known as the "Grits Capital of the World", St. George is

famous for its World Grits Festival occurring every Spring complete with a grits eating contest and the crowning of "Miss Grits" and a large Holiday Parade every December.

St. George offers an agricultural district unique to Dorchester County with quiet streets and well-kept older homes. Additionally, St. George proudly carries the tagline of the "Town of Friendly People" and boasts many opportunities for outdoor recreation and cultural significance including the Edisto River, Methodist campground, Lourie Theater, and several town parks.



Education K-12



Families with school-aged children have more options than ever within the four school districts - Berkeley County School District, Charleston County School District, and Dorchester County School Districts 2 and 4 - that comprise the region's public educational landscape.

Many of the highest performing public schools in the state and the nation are among the more than 150 local schools that educate some 106,000 students in these districts. Each district has achieved "Excellent" ratings on the annual evaluation by the South Carolina Department of Education.



Education K-12



- All school-aged children are required to be enrolled in a school, either public, private or home school.
- Schools are funded by property taxes, administered by District Superintendents and governed by trustees elected by the general electorate to serve on their respective district school board. School boards approve budgets, school year calendars and bell times.
- Elementary school is Kindergarten through 5th grade (typically ages 5 -11); Middle School is 6th 8th grade (typically ages 11 -14); high school is 9th 12th grade (typically ages 14 -18).
- There is no cost to attend public school, although there is often an annual activity and/or book fee (typically < \$50). Bus transportation is provided for students who live more than 1.5 miles from their school. Lunch cost is covered for students whose families meet federal economic criteria.
- Students are zoned to attend certain schools based on their primary residence location.
 Families can petition their Constituent School Board for a waiver to attend a school in another zone under certain circumstances.
- Students with special needs (physical, emotional or learning disabilities) are provided supportive services at no charge.
- Teachers in public schools are trained education professionals certified by the State Department of Education.



Education K-1



From Montessori schools to traditional neighborhood schools, to district-wide magnet and charter schools with various specialty curricula, to after school enrichment and extension programs, to statewide Governor's Schools for gifted students, there are numerous options to meet families and students' needs. Community leaders and organizations such as Tri-County Cradle to Career and the Chambers of Commerce ensure ongoing community investment in educational excellence.



Berkeley County Primary & Elementary Schools

School	Location	Grade Span	Primary, Elementary, Middle
Goose Creek Primary	Goose Creek, SC 29445	PK-2	Primary
Westview Primary School	Goose Creek, SC 29445	PK-2	Primary
Berkeley Elementary School	Moncks Corner, SC 29461	PK-2	Primary
Sangaree Elementary	Summerville, SC 29483	PK-2	Primary
Daniel Island School	Charleston, SC 29492	PK-8	Elementary
Philip Simmons Elementary	Charleston, SC 29492	K-4	Elementary (new in 2016)
Cross Elementary	Cross, SC 29436	PK-6	Elementary
Boulder Bluff Elementary	Goose Creek, SC 29445	PK-5	Elementary
Devon Forest Elementary School	Goose Creek, SC 29445	PK-5	Elementary
Howe Hall Arts Infused Magnet School_♦	Goose Creek, SC 29445	K-5	Elementary
Marrington Elementary School	Goose Creek, SC 29445	PK-5	Elementary
Sedgefield Intermediate School	Goose Creek, SC 29445	3-5	Elementary
Westview Elementary School	Goose Creek, SC 29445	3-5	Elementary
Hanahan Elementary School	Hanahan, SC 29410	PK-4	Elementary
Tanner/Foster Creek Area Elementary School	Hanahan, SC 29410	PK-5	Elementary (opening 2018)
Cainhoy Elementary/Middle School	Huger, SC 29450	PK-8	Elementary
College Park Elementary	Ladson, SC 29456	PK-5	Elementary
Berkeley Intermediate School	Moncks Corner, SC 29461	3-5	Elementary
Foxbank Elementary School	Moncks Corner, SC 29461	K-5	Elementary (opening 2018)
H.E. Bonner Elementary School	Moncks Corner, SC 29461	PK-5	Elementary
Whitesville Elementary	Moncks Corner, SC 29461	PK-5	Elementary
J. K. Gourdin Elementary	Pineville, SC 29468	PK-5	Elementary
St. Stephen Elementary School	St. Stephen, SC 29479	PK-5	Elementary
Cane Bay Elementary School	Summerville, SC 29483	PK-4	Elementary
Nexton Elementary School	Summerville, SC 29483	K-5	Elementary
Sangaree Intermediate School	Summerville, SC 29486	3-5	Elementary

Berkeley County Middle & High Schools

Middle Schools	Location	Grade Span
Daniel Island School	Charleston, SC 29492	PK-8
Philip Simmons Middle School	Charleston, SC 29492	5-8
Cross High School	Cross, SC 29436	7-12
Marrington Middle School of the Arts	Goose Creek, SC 29445	6-8
Sedgefield Middle School	Goose Creek, SC 29445	6-8
Westview Middle School_	Goose Creek, SC 29483	6-8
Hanahan Middle School	Hanahan, SC 29410	5-8
Cainhoy Elementary/Middle School	Huger, SC 29450	PK-8
College Park Middle	Ladson, SC 29456	6-8
Sangaree Middle School	Ladson, SC 29456	6-8
Berkeley Middle School	Moncks Corner, SC 29461	6-8
Macedonia Middle School	Moncks Corner, SC 29461	6-8
St. Stephen Middle	St. Stephen, SC 29479	6-8
Cane Bay Middle School	Summerville, SC 29483	5-8

High Schools	Location	Grade Span	Career Academies
Cross High School	Cross, SC 29436	7-12	Engineering, Business & IT, Health Professions
<u>Goose Creek High School</u>	Goose Creek, SC 29445	9-12	Engineering, Welding, Mechatronics, Business & IT, Health Professions
Stratford High School	Goose Creek, SC 29445	9-12	Engineering, Business & IT, Health Professions
Hanahan High School	Hanahan, SC 29410	9-12	Engineering, Business & IT, Health Professions
Berkeley County Middle College High School_♦	Moncks Corner, SC 29461	11-12	
Berkeley High School *	Moncks Corner, SC 29461	9-12	Engineering, Automotive, Welding, Building Construction, Business & IT, Health Professions
Timberland High School	St. Stephen, SC 29479	9-12	Engineering, Automotive, Building Construction, Environment and Natural Resources, Business & IT, Health Professions
Cane Bay High School	Summerville, SC 29483	9-12	Engineering, Welding, Environment and Natural Resources, Business & IT, Health Professions
Philip Simmons High School	Charleston, SC 29492	9-12	Opening 2017

Charleston County Primary & Elementary Schools

School	Location	Grade Span	Primary/Elementary
Carolina Voyager Charter School	Charleston, SC 29403	K-2	Primary
Midland Park Primary	Charleston, SC 29406	PK-1	Primary
Laurel Hill Primary School	Mt. Pleasant, SC 29466	PK-2	Primary
Meeting St. ES @ Brentwood	N Charleston, SC 29405	PK-1	Primary
Buist Academy	Charleston, SC 29401	K-8	Elementary
Memminger School of Global Studies •	Charleston, SC 29401	PK-6	Elementary
Charleston Development Academy Public Charter School	Charleston, SC 29403	PK-8	Elementary
Charleston Progressive Academy	Charleston, SC 29403	PK-6	Elementary
James Simons Elementary School	Charleston, SC 29403	PK-6	Elementary
Julian Mitchell Math and Science Elementary School	Charleston, SC 29403	PK-6	Elementary
Mitchell Elementary School	Charleston, SC 29403	PK-6	Elementary
Sanders-Clyde Elementary School	Charleston, SC 29403	PK-8	Elementary
Ashley River Creative Arts Elementary_	Charleston, SC 29407	K-5	Elementary
Orange Grove Elementary Charter School	Charleston, SC 29407	PK-5	Elementary
St Andrew's School of Math and Science	Charleston, SC 29407	K-5	Elementary
Stono Park Elementary School	Charleston, SC 29407	PK-5	Elementary
Harbor View Elementary School	Charleston, SC 29412	PK-5	Elementary
James Island Elementary School	Charleston, SC 29412	PK-5	Elementary
Murray-LaSaine Elementary School	Charleston, SC 29412	PK-5	Elementary
Stiles Point Elementary School	Charleston, SC 29412	PK-5	Elementary
Drayton Hall Elementary School	Charleston, SC 29414	PK-5	Elementary
Montessori Community School	Charleston, SC 29414	PK-8	Elementary
Oakland Elementary School	Charleston, SC 29414	PK-5	Elementary
Pattison's Academy for Comprehensive Education	Charleston, SC 29414	K-12	Elementary
Springfield Elementary School	Charleston, SC 29414	PK-5	Elementary
Jane Edwards Elementary School	Edisto Island, SC 29438	PK-5	Elementary
Minnie Hughes Elementary School	Hollywood, SC 29449	PK-5	Elementary
Angel Oak Elementary School	Johns Island, SC 29455	PK-5	Elementary
Mt. Zion Elementary School	Johns Island, SC 29455	PK-5	Elementary
Ladson Elementary School	Ladson, SC 29456	PK-5	Elementary

* International Baccalaureate

Magnet School

Charleston County Primary & Elementary Schools

School	Location	Grade Span	Primary /Elementary
St. James-Santee Elementary School	McClellanville, SC 29458	PK-5	Elementary
Belle Hall Elementary School	Mt. Pleasant, SC 29464	PK-5	Elementary
East Cooper Montessori Charter School	Mt. Pleasant, SC 29464	1-8	Elementary
James B. Edwards Elementary School	Mt. Pleasant, SC 29464	PK-5	Elementary
Mamie P. Whitesides Elementary School	Mt. Pleasant, SC 29464	PK-5	Elementary
Mt. Pleasant Academy	Mt. Pleasant, SC 29464	PK-5	Elementary
Charles Pinckney Elementary School	Mt. Pleasant, SC 29466	3-5	Elementary
Jennie Moore Elementary School	Mt. Pleasant, SC 29466	PK-5	Elementary
Hunley Park Elementary School	North Charleston, SC 29404	PK-5	Elementary
Chicora School of Communications: An Elementary Magnet •	North Charleston, SC 29405	PK-5	Elementary
Edmund A. Burns Elementary	North Charleston, SC 29405	PK-5	Elementary
Mary Ford Elementary School	North Charleston, SC 29405	PK-5	Elementary
North Charleston Creative Arts Elementary	North Charleston, SC 29405	K-4	Elementary
North Charleston Elementary School	North Charleston, SC 29405	PK-5	Elementary
A. C. Corcoran Elementary School	North Charleston, SC 29406	PK-5	Elementary
Malcolm C. Hursey Elementary School	North Charleston, SC 29406	PK-8	Elementary
Matilda F. Dunston Elementary School	North Charleston, SC 29406	PK-3	Elementary
Lambs Elementary School	North Charleston, SC 29418	PK-5	Elementary
W. B. Goodwin Elementary School	North Charleston, SC 29418	PK-5	Elementary
Pepperhill Elementary School	North Charleston, SC 29420	PK-5	Elementary
Pinehurst Elementary School	North Charleston, SC 29420	2-5	Elementary
E. B. Ellington Elementary School	Ravenel, SC 29470	PK-5	Elementary
Sullivan's Island Elementary School	Sullivans Island, SC 29482	PK-5	Elementary
Edith L. Frierson Elementary School	Wadmalaw, SC 29487	PK-5	Elementary

Charleston County Middle Schools

Middle Schools	Location	Grade Span
Buist Academy_♦	Charleston, SC 29401	K-8
Burke Middle & High School	Charleston, SC 29403	7-12
Charleston Charter School for Math and Science	Charleston, SC 29403	6-12
Charleston Development Academy Public Charter School	Charleston, SC 29403	PK-8
Sanders-Clyde Elementary School	Charleston, SC 29403	PK-8
West Ashley Middle School	Charleston, SC 29407	6-8
Fort Johnson Middle School	Charleston, SC 29412	6-8
James Island Middle School	Charleston, SC 29412	6-8
C. E. Williams Middle School for Creative and Scientific Arts	Charleston, SC 29414	6-8
Montessori Community School	Charleston, SC 29414	PK-8
Pattison's Academy for Comprehensive Education	Charleston, SC 29414	K-12
Baptist Hill High School	Hollywood, SC 29449	6-12
Haut Gap Middle School_	Johns Island, SC 29455	5-8
East Cooper Montessori Charter School	Mt. Pleasant, SC 29464	1-8
Laing Middle School ♦	Mt. Pleasant, SC 29464	6-8
Moultrie Middle School	Mt. Pleasant, SC 29464	6-8
Thomas C. Cario Middle School	Mt. Pleasant, SC 29466	6-8
Charleston County School Of The Arts	North Charleston, SC 29405	6-12
Military Magnet Academy	North Charleston, SC 29405	6-12
Morningside Middle School	North Charleston, SC 29405	6-8
Malcolm C. Hursey Elementary School	North Charleston, SC 29406	PK-8
Jerry Zucker Middle School of Science	North Charleston, SC 29418	6-8
Northwoods Middle School	North Charleston, SC 29420	6-8

Charleston County High Schools

High Schools	Location	Grade Span	Career Academies
Burke Middle & High School	Charleston, SC 29403	7-12	Engineering, Culinary, Business, Computer Science, Health Professions
Charleston Charter School for Math and Science	Charleston, SC 29403	6-12	
James Island Charter High School_*	Charleston, SC 29412	9-12	
Pattison's Academy for Comprehensive Education	Charleston, SC 29414	K-12	
West Ashley High School	Charleston, SC 29414	9-12	Engineering, Mechatronics, Computer Science, Health Professions
Baptist Hill High School	Hollywood, SC 29449	6-12	Business & IT
St. John's High School	Johns Island, SC 29455	9-12	Hospitality and Tourism, Computer Science
<u>Wando High School</u>	Mt. Pleasant, SC 29466	9-12	School of Math, Science and Engineering, Transportation & Logistics, Business & IT, Health and Human Services, Arts and Humanities
Academic Magnet High School •	North Charleston, SC 29405	9-12	Computer Science
Charleston County School Of The Arts	North Charleston, SC 29405	6-12	Arts
Garrett Academy of Technology	North Charleston, SC 29405	9-12	Health Professions
Greg Mathis Charter High School	North Charleston, SC 29405	9-12	
Military Magnet Academy	North Charleston, SC 29405	6-12	Culinary, Computer Science
North Charleston High School	North Charleston, SC 29405	9-12	Engineering, Law Enforcement, Graphic Design, Business, Culinary, Health Professions
R. B. Stall High School	North Charleston, SC 29418	9-12	Engineering, Business and Marketing, Health Professions

Dorchester 2 Elementary, Middle & High Schools

Schools	Location	Grade Span	Elementary/Middle School
Joseph R. Pye Elementary	Ladson, SC 29456	PK-5	Elementary
Oakbrook Elementary	Ladson, SC 29456	PK-5	Elementary
Eagle Nest Elementary	N. Charleston, SC 29420	PK-5	Elementary
Windsor Hill Arts Infused Elementary *	N. Charleston, SC 29420	PK-5	Elementary
Alston-Bailey Elementary	Summerville, SC 29483	PK-5	Elementary (new in 2016)
Beech Hill Elementary	Summerville, SC 29485	PK-5	Elementary
Eugene Sires Elementary	Summerville, SC 29483	PK-5	Elementary (new in 2016)
Flowertown Elementary	Summerville, SC 29485	PK-5	Elementary
Fort Dorchester Elementary	Summerville, SC 29485	PK-5	Elementary
James H. Spann Elementary	Summerville, SC 29483	PK-5	Elementary
Knightsville Elementary	Summerville, SC 29483	PK-5	Elementary
Newington Elementary	Summerville, SC 29485	PK-5	Elementary
Sand Hill Elementary	Summerville, SC 29485	PK-5	Elementary (new in 2016)
Summerville Elementary	Summerville, SC 29483	PK-5	Elementary
William M. Reeves Elementary	Summerville, SC 29483	PK-5	Elementary
Oakbrook Middle	Ladson, SC 29456	6-8	Middle
River Oaks Middle	N. Charleston, SC 29420	6-8	Middle
Alston Middle	Summerville, SC 29483	6-8	Middle
Charles B. DuBose Middle	Summerville, SC 29483	6-8	Middle
Gregg Middle	Summerville, SC 29483	6-8	Middle
Rollings Middle School of the Arts	Summerville, SC 29483	6-8	Middle

Rollings Wilddle School of the Arts	Summerville, SC 29483	6-8	IVIIdale

<u>High Schools</u>	Location	Grade Span	Career Academies
Fort Dorchester High *	N. Charleston, SC 29420	9-12	Engineering, Business, Finance & Management, Culinary and Hospitality
Summerville High	Summerville, SC 29483	9-12	Engineering, Business, Finance & Management, Computer Science, Health Professions
Ashley Ridge High	Summerville, SC 29485	9-12	Engineering, Business Finance & Management, Health Professions

Dorchester 4 Elementary, Middle & High Schools

Schools	Location	Grade Span	Elementary/Middle/ Secondary (High School)
Clay Hill Elementary School	Ridgeville, SC 29472	PK-5	Elementary
Harleyville Elementary School	Dorchester, SC 29437	PK-5	Elementary
Williams Memorial Elementary	Saint George, SC 29477	PK-5	Elementary
Harleyville-Ridgeville Middle School	Dorchester, SC 29437	6-8	Middle
Saint George Middle School	Saint George, SC 29477	6-8	Middle
Woodland High School	Dorchester, SC 29437	9-12	Secondary (High School)

More Info on Schools & Programs:

International Baccalaureate® (IB) Schools

Aims to develop inquiring, knowledgeable and caring young people who help to create a better and more peaceful world through intercultural understanding and respect. Programs encourage both personal and academic achievement, challenging students to excel in their studies and in their personal development.

Magnet Schools

Have a focused theme and aligned curricula. They are free public elementary and secondary schools of choice that are operated by school districts or a consortium of districts. Magnet schools are typically more "hands on – minds on" and use an approach to learning that is inquiry or performance/project based. They use state, district, or Common Core standards in all subject areas, however, they are taught within the overall theme of the school.

Career Academies

A school-within-a-school structure, offering personalized learning environments through curricula combining academic and occupation-related course requirements that promote applied learning and satisfy college entrance requirements. Academies establish partnerships with local employers to build sequences of career awareness and work-based learning opportunities for their students. <u>https://www.charlestonchamber.net/careeracademies/</u>



The region boasts a number of excellent private and parochial schools for families and students who seek an alternative to public schools. For example, Pinewood Prep, 107-year old Ashley Hall, and Porter-Gaud, which dates to Porter Military Academy's founding in 1867, have longstanding traditions of excellence. Private schools do not have to follow state-mandated curriculum standards and can establish their own faculty hiring/firing requirements. They can also have selective admission criteria for their students.

Links to Private Schools

Daniel Island:

Bishop England High School (9 – 12)

Mount Pleasant:

- Christ Our King-Stella Maris School (pre-K 8)
- Coastal Christian Preparatory School (K 12)
- Palmetto Christian Academy (pre-K 12) <u>Trident Academy</u>
 <u>The University School of the Lowcountry (1 – 8)</u>

Charleston/West Ashley:

- Addlestone Hebrew Academy (K 8) Ashley Hall (aged 2 – 5, boys and girls; K - 12, girls only)
- <u>Charleston Catholic</u>
 <u>Charleston Day School (K 8)</u>
 The Cooper School
- First Baptist School of Charleston (K 12) Mason Preparatory School (K – 8)
- Porter-Gaud School (K 12)

Moncks Corner

► <u>St. John's Christian Academy</u>

► Religious-Affiliation

Johns Island: Charleston Collegiate School (pre-K – 12)

North Charleston:

Cathedral Academy (K – 12)

Summerville:

Charis Academy

- ► The Oaks Christian School
- Pinewood Preparatory School (pre-K 12)
- Ridge Christian Academy
- ► Summerville Catholic School (K 8)

St. George:

► Dorchester Academy (K – 12)

Higher Education & Lifelong Learning



The Charleston metro is home to multiple four-year undergraduate institutions, a major medical university, a law school, a leading two-year technical college, and numerous other degree-granting professional development programs. Access to libraries, art galleries and performances, watching college athletics and hearing visiting lecturers opens opportunities both for the student body and citizens and neighbors.

Adults and young professionals in the Charleston metro region can audit or enroll in courses to further their career or avocational interests, and advanced high school students in the region can take advantage of dual-credit opportunities and apprenticeships offered through Trident Tech and other institutions.

Recent college graduates across the country are moving to Charleston to begin their career, resulting in a 58% population growth among Millennials from 2000 - 2012, making this one of the top metro regions in the country for percentage of population holding college degrees.



Higher Education

Higher Education & Lifelong Learning

Charleston Region:

- American College of Building Arts
- <u>The Citadel</u>
- <u>Charleston Art Institute</u>
- <u>Charleston School of Law</u>
- <u>Charleston Southern</u>
- <u>College of Charleston</u>
- Lowcountry Graduate Center
- <u>MUSC</u>
- <u>Trident Technical College</u>

Clemson Affiliates:

- <u>Charleston Cooperative Extension</u>
- <u>Clemson Architecture Center in</u> <u>Charleston</u>
- <u>Clemson University Restoration Institute</u>
- <u>SCE&G Energy Innovation Center</u>
- Zucker Family Graduate Education Center

University of South Carolina Affiliates:

- <u>Campuses throughout Lowcountry</u>
- <u>Charleston Field School</u> (Dept. of History Graduate School Program)

Southeast Region Resources: (Within a day's drive)





- <u>Colleges and Universities in Georgia</u>
- <u>Colleges and Universities in North</u> <u>Carolina</u>
- <u>Research Triangle Park</u>





Working in Charleston

The Charleston metro is thriving with unprecedented business growth and economic diversification, with both multinational corporations and fast-growing startups taking advantage of our globally competitive business environment. In addition to the port, aeronautics and automotive manufacturing, other leading economic drivers include: healthcare, higher education, high tech, and tourism.

Charleston offers the workforce and talent companies need to succeed and grow.

From 2010 to 2015, our skilled labor pool has grown four and a half times faster than the U.S. average and twice as fast as South Carolina's average. A steady stream of well-educated young talent, who come for jobs – or create their own in our businessfriendly community – are helping to boost that number, and in turn their entrepreneurial energy creates new job opportunities for all.

Entrepreneurial Resources

- Berkeley Chamber of Commerce
- <u>Charleston Metro Chamber of Commerce</u>
- Greater Summerville/Dorchester
 County Chamber of Commerce

Working in Charleston





- Blackbaud, Inc.
- <u>Benefitfocus</u>
- The Boeing Company
- Kiawah Island Golf Resort/ The Sanctuary at Kiawah
- KapStone Charleston Kraft LLC
- Nucor Steel
- Roper St. Francis Healthcare
- Robert Bosch LLC
- <u>SAIC</u>

ARRING blackbaud





Working in Charleston

Full list of Employers by Industry

Community Service

Generosity, volunteerism and concern for the well-being of others are deeply-held values shared by this community. A collaborative spirit among non-profit organizations and leaders helps leverage resources and ensure that programs and outreach efforts are as effective as possible.

There are numerous avenues for becoming involved in the philanthropic culture that makes the Charleston metro such an engaged, generous and warm-hearted place to live. The following organizations offer a starting place for those interested in exploring jobs in non-profit sector, as well as volunteer or donor opportunities.

Guide to Local Charities:

- American Red Cross
- Coastal Community Foundation (many resources)
- Lowcountry Food Bank
- One80 Place
- <u>South Carolina Association of Nonprofit</u>
 Organizations (SCANPO)

Organizations (SCANPO)

- <u>Trident United Way</u>
- <u>Tri-County Cradle To</u> Career Collaborative



Working in Charleston



Health & Wellness



People from across the Southeast and the country come to seek the medical expertise of Charleston area doctors. The Medical University of South Carolina (MUSC) attracts leading international researchers in cancer care, cardiology and pediatrics, among other specialties, and trains the healthcare professionals of tomorrow.

Nationally-ranked hospitals within the Roper St. Francis system and smaller

community hospitals across the region draw doctors trained at the most distinguished institutions in the country. Trident Health's Emergency Department Director recently earned a national distinguished recognition award as director of the year.

An emphasis on wellness, prevention and healthy living comes with the territory, given our region's abundant outdoor recreation, fitness and healthrelated activities, as well as our numerous farmers markets and ready supply of fresh, local seafood, vegetables and fruits, and organic produce.



Health & Wellness



- Call 911 in a health emergency. Emergency Medical Services (EMS) and an ambulance will respond.
- Health care is paid for on a fee-for-service basis, so patients either pay out-of-pocket or with private health insurance.
- Health insurance coverage often determines which doctors/services you can access, so consult your network of providers.
- Hospital Emergency Rooms are open 24/7 for crisis situations: stroke, shortness of breath/heart attack, severe injury or broken bones, sudden illness, etc.
- Urgent Care and Express Care facilities can often address less acute or non-life threatening medical concerns (cold, flu, concussion, sprains, Xrays, etc)
- Your primary care doctor generally makes initial diagnosis and referral to medical specialists as needed.



Health & Wellness

Health Care Resources

Hospitals:

East Cooper Medical Center

East Cooper Medical Center healthgrade

<u>MUSC</u>

<u>MUSC healthgrade</u>

Roper St. Francis

- Roper Hospital healthgrade
- Bon Secours St. Francis healthgrade
- Mount Pleasant Hospital healthgrade

Palmetto Behavioral Health

Trident Health

- Summerville Medical Center
- <u>Trident Health healthgrade</u>

Other Resources:

<u>American Cancer Society</u> (call local office: (843) 744-1922)

American Heart Association Charleston Affiliate

American Red Cross SC region

Charleston Area National Alliance for the Mentally III (NAMI)

DHEC Charleston Public Health Clinics



Nursing Homes and Extended Care facilities

Palmetto Poison Center (Call Local Poison Control: 800-922-1117)

<u>SC Department of Health and Environmental</u> <u>Control</u> (DHEC)

Teenline: 747-8336, 800-273-8255

Veterinary specialty care



The main mode of transportation in the Charleston metro area, as with much of the Southeast, is by car, especially in the rural counties. In urban areas of Charleston and in select parts of Mount Pleasant, North Charleston and West Ashley, bicycling and walking are often good options as well.

The Charleston Area Regional Transportation Authority (CARTA) offers free Trolley shuttles around the peninsula. CARTA offers rapid bus transit from downtown to Summerville and points North, as well as bus service throughout

Mount Pleasant, North Charleston, West Ashley and James Island, and shuttles to and from the airport.





- Unless otherwise noted, cars are allowed to turn "right on red" so
 pedestrians crossing streets need to look for turning vehicles.
- Bicycles are considered vehicles and both have a right to share the road in South Carolina and must obey all traffic rules. Helmets are highly recommended but not mandatory.
- Parking is restricted in downtown areas and at the beaches, so follow posted
- parking guidelines to avoid being ticketed or towed.
- All cars must be registered with the SC Department of Motor Vehicles and insured, and all drivers must be licensed.
- Seatbelts are required. Texting while driving is illegal.



Getting Around

Getting Around

<u>Amtrak</u> (local train station located in North Charleston)

<u>Charleston Area Regional Transportation</u> <u>Authority (CARTA)</u> <u>TriCounty Link</u>

<u>Charleston Cab Company</u> (843-566-5757) <u>Charleston Green Taxi</u> (843-819-0846) <u>Lyft</u> <u>Uber</u>

Charleston International Airport (CHS)

Executive Airports/FBOs

- <u>Atlantic Aviation and Landmark Aviation</u> Runway length: 9001 feet (2,743 meters)
- <u>Berkeley County Airport</u> (Moncks Corner) *Runway length: 5,000 feet (1,524 meters)*
- <u>Charleston Executive Airport/Atlantic Aviation</u> (Johns Island) Runway length: 3,700 feet (1,128 meters)
- <u>Dorchester County Airport</u> (Summerville) *Runway length: 5,001 feet (1,524 meters)*
- <u>Dorchester County Airport</u> (St. George) *Runway length: 3,201 feet (976 meters)*



• <u>Mount Pleasant Regional Airport</u> – (Faison Field) *Runway length: 3,700 feet (1,128 meters)*

Bicycling:


- Affordabike Bicycle Shop (Bike Rentals)
- Bicycle Shoppe
- <u>Charleston Moves</u>
- Interactive Bike Map

Department of Motor Vehicles*:

How to register a car, get a license, links to resources:

- *<u>DMV made simple</u>
- <u>Registering your car in SC</u>

Recreation & Sports



For lovers of the outdoors, there are many options for fun adventures in the threecounty region. From beach walking to kayaking through endlessly winding waterways, from bicycle rides to sunset sails, from kids splashing in water parks to adult birding excursions, there's something for every level of athlete, explorer, or outdoor aficionado.

Where else can you hike the Palmetto Trail in the morning and surf at the beach in the afternoon, then take in a Riverdogs game while watching the sunset paint the Ashley River horizon? The annual Cooper River Bridge Run 10K inspires thousands of people to walk and run, and numerous organized bike rides, charity walks/runs, and water activities fill the calendar with fitness-focused activities.



Having Fun

City Parks and Recreation:

- <u>Charleston Recreation Department</u>
- Isle of Palms Recreation Department
- Mount Pleasant Recreation Department
- <u>Town of Summerville Parks & Recreation</u>

Local Spectator Sports:

- <u>Charleston Riverdogs baseball</u>
- <u>Charleston Battery soccer</u>
- <u>SC Stingrays hockey</u>
- Volvo Car Open tennis tournament (April)

Living Here – Local Lifestyle

"Things to See & Do"


Fishing information

Sailing

County Parks:

- <u>Charleston County Parks and Recreation</u> <u>Commission</u> (CCPRC)
- Dorchester County parks

National parks in SC



SC State parks:

- <u>Charles Towne Landing State Historic</u> <u>Site</u>
- <u>Colonial Dorchester State Historic Site</u>
- Edisto Beach State Park
- <u>Givhans Ferry State Park</u>
- Hampton Plantation Historic Site

Lowcountry Senior Center

YMCA

Recreation & Sports



Lowcountry residents have always had an appreciation for the arts. In fact, Charleston is home to America's first public theater, the <u>Dock Street Theatre</u>. Today, that creative legacy is more vibrant and lively than ever, with thriving community theaters, a brand new Gaillard Center where the Charleston Symphony Orchestra and international performers take the stage, ballet and modern dance groups, edgy art exhibits and art studios, and innumerable arts events, from improv comedy to

spoken word poetry to chamber music.

While large-scale internationally recognized festivals like Spoleto Festival USA and the Charleston Wine + Food Festival draw thousands of patrons, the day-to-day creative life of the region is celebrated in sweetgrass basket weavers and mural painters, the professional actors and writers, graphic designers and architects, pastry chefs and sommeliers, singers, and choir directors who call the region home.



Arts & Culture

Cultural Resources

Dining:

When dining out, tax and gratuity is NOT typically included in the menu price unless noted.

- **Charleston Restaurant Association**
- **Charleston Restaurant Week**
- **Charleston Eater**

Classical Music:

- **Charleston Symphony Orchestra**
- North Charleston POPS
- Summerville Orchestra

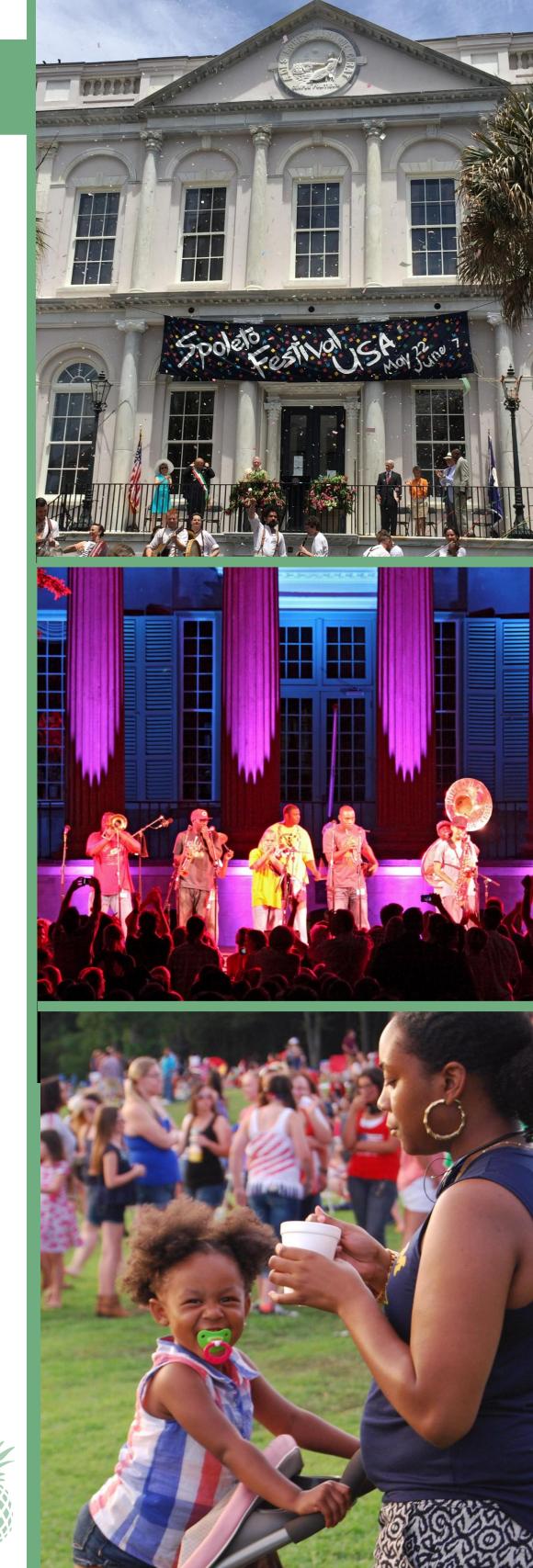
Festivals:

- **Charleston Wine and Food Festival**
- **Flowertown Festival**
- **MOJA Arts Festival** •
- **Piccolo Spoleto Festival**
- Southeastern Wildlife Exposition (SEWE)
- **Spoleto Festival USA**
- World Grits Festival

Local/Regional Arts Councils:

- **Charleston Office of Cultural Affairs**
- **Charleston Regional Alliance for the Arts**
- North Charleston Cultural Arts Department
- South Carolina Arts Commission
- South Carolina Humanities

Public Libraries:



- **Berkeley County Public Libraries**
- **Charleston County Public Libraries**
- **Dorchester County Public Libraries**

Museums:

- **Charleston Museum**
- Children's Museum of the Lowcountry
- Gibbes Museum of Art
- SC Aquarium



Quick Reference

Apply for a driver's license

Apply for citizenship or work permits

Access emergency services

Access emergency services; Hurricane evacuation info

Electricity Hook-Up:

- Berkeley Electric Cooperative New Member Handbook;
- SC Electric & Gas, Co.

Register for School:

- Berkeley County School District
- <u>Charleston County School District</u>
- Dorchester County District 2
- Dorchester County District 4

Pay Taxes:

- State Tax
- Berkeley County
- <u>Charleston County</u>
- Dorchester County

Utilities Provider:

South Carolina's State Tree, the **Palmetto**, was instrumental in Colonel Moultrie's defense of Sullivan's Island against an attack by British warships in June 1776. The palmetto tree and

- Berkeley County Water & Sewer
- Charleston County:

<u>Hook up utilities</u> <u>Access Public Works departments</u>

 Dorchester County Hook Up Water & Sewer

WELCOME HOME!

crescent are featured on the state flag.

Copyright © 2016 Charleston Regional Development Alliance